

Ride Brief

The overnighter gets you as far away from the Bay Area as you can get in a two day period. This fantastic ride allows you to overnight in one of the most unique areas along the California Coast: Big Sur. No matter what your taste, fancy to funny, it's all here for you on this tour. Stay at the Big Sur Inn and have dinner at Nepenthe at sunset overlooking the Pacific Ocean. You will never forget it!

Ride Detail

From: 1886 W San Carlos Street, San Jose, CA 95128 **To:** 1886 W San Carlos Street, San Jose, CA 95128

Driving Distance: 362.1 miles **Time:** 1 day, 2 hours, 2 minutes

Ride Map: Overview





Ride Map: Timetable

Time	Distance	Instruction
DAY 1	'	
9:00 AM	0.0	1 Depart 1886 W San Carlos St, San Jose, CA 95128 on W San Carlos St (East) for 1.5 mi
9:04 AM	1.5	Turn RIGHT (South-East) onto Bird Ave for 0.3 mi
9:04 AM	1.8	Turn LEFT (East) onto Ramp for 0.6 mi towards I-280
9:06 AM	2.4	Continue (East) on Grant St for 76 yds
9:06 AM	2.4	2 At S Almaden Blvd, San Jose, CA 95110, turn RIGHT (South) onto Vine St for 0.2 mi
9:07 AM	2.6	Turn LEFT (East) onto (W) Virginia St for 0.7 mi
9:09 AM	3.3	Bear RIGHT (East) onto Ramp for 0.2 mi towards I-280 / US-101
9:09 AM	3.5	Merge onto I-280 [Junipero Serra Fwy] (East) for 1.0 mi
9:10 AM	4.5	Turn off onto Ramp for 1.1 mi towards US-101 / Los Angeles
9:12 AM	5.6	Continue (South-East) on US-101 [Bayshore Fwy] for 31.0 mi
9:48 AM	36.6	Bear RIGHT (South) onto Ramp for 0.2 mi towards CA-25 / Hollister / Pinnacles National Mon
9:49 AM	36.9	Merge onto SR-25 [Bloomfield Ave] (East) for 12.4 mi
10:10 AM	49.3	Turn LEFT (East) onto Local road(s) for 32 yds
10:10 AM	49.3	3 At Hollister, return West on Local road(s) for 32 yds
10:11 AM	49.3	Turn LEFT (South) onto SR-25 [San Benito St] for 62.8 mi
12:01 PM	112.1	4 At 49395 SR-25, King City, CA 93930, turn LEFT (East) onto SR-198 for 0.2 mi
12:01 PM	112.3	Bear RIGHT (South-East) onto Peach Tree Rd for 13.6 mi
12:25 PM	125.8	Turn RIGHT (West) onto Indian Valley Rd for 32 yds
12:25 PM	125.9	5 At Indian Valley Rd, San Ardo, CA 93450, stay on Indian Valley Rd (West) for 25.1 mi
1:08 PM	150.9	Bear RIGHT (South) onto Cross Canyons Rd for 174 yds
1:09 PM	151.0	Continue (South-West) on River Rd for 0.5 mi
1:10 PM	151.5	Turn RIGHT (North) onto Prado PI for 109 yds
1:11 PM	151.5	Turn LEFT (West) onto Local road(s) for 32 yds
1:11 PM	151.6	6 At San Miguel, return East on Local road(s) for 32 yds
1:11 PM	151.6	Turn RIGHT (South) onto Prado PI for 109 yds
1:12 PM	151.6	Turn RIGHT (West) onto River Rd for 109 yds
1:12 PM	151.7	Continue (West) on 14th St for 142 yds



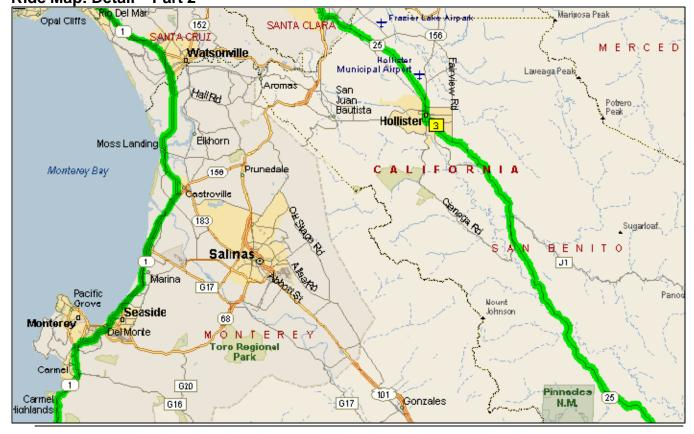
1:13 PM	151.8	Turn LEFT (South) onto Mission St for 0.9 mi
1:15 PM	152.7	7 At US-101, Paso Robles, CA 93446, return East on Mission St for 43 yds
1:15 PM	152.7	Bear LEFT (North) onto Ramp for 54 yds
1:15 PM	152.8	Bear RIGHT (North) onto US-101 for 0.4 mi
1:15 PM	153.2	Bear RIGHT (North) onto Ramp for 109 yds
1:15 PM	153.2	Turn LEFT (West) onto 10th St for 87 yds
1:15 PM	153.3	Turn LEFT (South) onto Ramp for 131 yds
1:15 PM	153.4	Bear RIGHT (South) onto US-101 for 11.2 mi
1:28 PM	164.6	8 At US-101 SR-46 Exit, bear RIGHT (South) onto Ramp for 0.1 mi
1:28 PM	164.7	Merge onto SR-46 (West) for 21.8 mi
2:06 PM	186.5	Turn RIGHT (North-West) onto SR-1 [HWY-1] for 0.4 mi
2:06 PM	187.0	9 At SR-1, stay on SR-1 [HWY-1] (North-West) for 74.3 mi
3:36 PM	261.3	Turn RIGHT (East) onto Pfeiffer Big Spur State Park for 0.3 mi
3:36 PM	261.6	Turn RIGHT (South-East) onto Local road(s) for 65 yds
3:36 PM	261.6	10 Arrive Big Sur
		End of day
DAY 2		
9:00 AM	261.6	Depart Big Sur on Local road(s) (North-West) for 65 yds
9:00 AM	261.6	Turn LEFT (West) onto Pfeiffer Big Spur State Park for 0.3 mi
9:01 AM	261.9	Turn RIGHT (North-West) onto SR-1 [HWY-1] for 71.3 mi
10:25 AM	333.2	11 At SR-17, turn off onto Ramp for 0.2 mi
10:25 AM	333.4	Merge onto SR-1 [SR-17] (South-West) for 0.6 mi
10:26 AM	334.0	Turn LEFT (South) onto Local road(s) for 21 yds
10:26 AM	334.1	Turn LEFT (East) onto SR-1 [Cabrillo Hwy] for 0.4 mi
10:26 AM	334.5	Turn off onto Ramp for 0.1 mi towards CA-17 / San Jose / Oakland
10:27 AM	334.6	Merge onto SR-17 (North) for 26.4 mi
10:59 AM	361.0	Turn off onto Ramp for 0.6 mi towards I-280 / Stevens Creek Blvd / San Francisco
11:00 AM	361.6	Bear RIGHT (East) onto Stevens Creek Blvd for 0.3 mi
	2/10	Continue (East) on W San Carlos St for 0.2 mi
11:01 AM	361.9	Continue (Eust) on W sun our os St for 0.2 iiii



Ride Map: Detail - Part 1

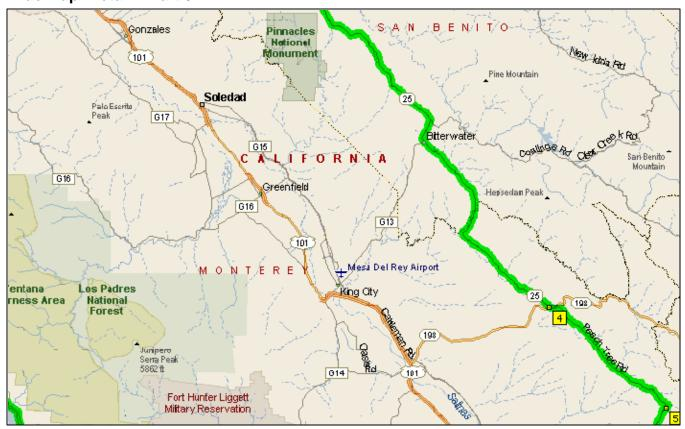








Ride Map: Detail - Part 3

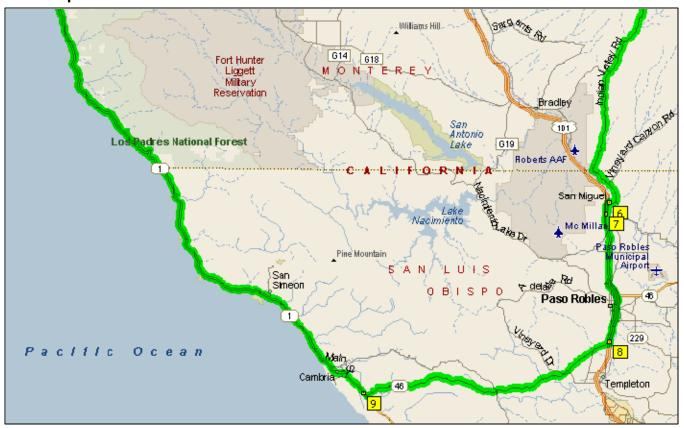


Ride Map: Detail - Part 4





Ride Map: Detail - Part 5



Ride Resources

Please visit www.sjbmw.com > community to find a list of useful resources.