

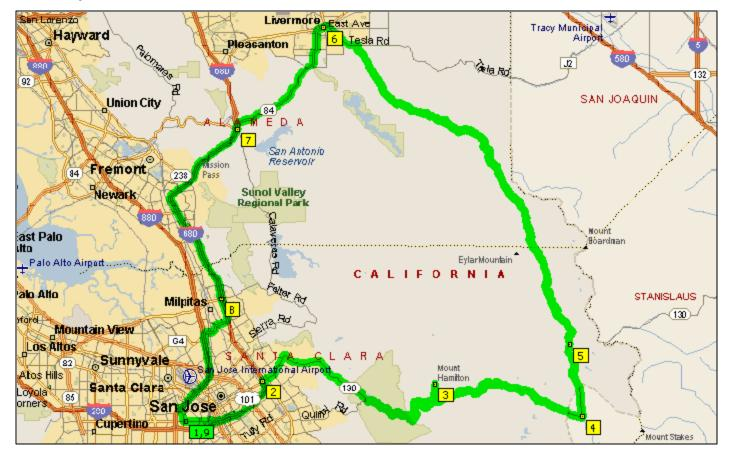
Ride Brief

From downtown San Jose you are just 30 minutes away from this 'escape'. It is hard to believe the open country side is so close and with the roads being excellent, on a good day, you can see the snow capped Sierras and the Pacific Ocean.

Ride Detail

From: 1886 W San Carlos Street, San Jose, CA 95128 To: 1886 W San Carlos Street, San Jose, CA 95128 Driving Distance: 110.3 miles Time: 3 hours, 17 minutes

Ride Map: Overview





Ride Map: Timetable

Time	Distance	Instruction
9:00 AM	0.0	1 Depart 1886 W San Carlos St, San Jose, CA 95128 on W San Carlos St (East) for 1.5 mi
9:04 AM	1.5	Turn RIGHT (South-East) onto Bird Ave for 0.3 mi
9:04 AM	1.8	Turn LEFT (East) onto Ramp for 0.5 mi towards I-280
9:06 AM	2.3	Merge onto I-280 [Junipero Serra Fwy] (East) for 2.0 mi
9:08 AM	4.3	Continue (North-East) on I-680 [Sinclair Fwy] for 1.7 mi towards I-680 / Sacramento
9:10 AM	6.0	Turn off onto Ramp for 0.5 mi towards Alum Rock Avenue
9:11 AM	6.4	Merge onto SR-130 [Alum Rock Ave] (West) for 87 yds
9:11 AM	6.5	2 At Alum Rock Ave, San Jose, CA 95116, return East on SR-130 [Alum Rock Ave] for 19.7 mi
9:51 AM	26.2	Turn LEFT (North) onto Local road(s) for 1.1 mi
9:53 AM	27.3	3 At Mount Hamilton, return South on Local road(s) for 1.1 mi
9:55 AM	28.4	Continue (South) on SR-130 [Mt Hamilton Rd] for 13.5 mi
10:21 AM	41.8	4 At SR-130, Mount Hamilton, CA 95140, stay on SR-130 [San Antonio Valley Rd] (North) for 4.8 mi
10:30 AM	46.6	Bear RIGHT (North) onto Mines Rd for 174 yds
10:31 AM	46.7	5 At 40987 Mines Rd, Livermore, CA 94550, stay on Mines Rd (North) for 27.9 mi
11:25 AM	74.6	Turn LEFT (West) onto Tesla Rd for 0.5 mi
11:27 AM	75.1	Bear RIGHT (West) onto S Livermore Ave for 1.9 mi
11:32 AM	76.9	Turn LEFT (South-West) onto SR-84 [1st St] for 0.2 mi
11:32 AM	77.1	6 At Livermore, stay on SR-84 [1st St] (West) for 8.9 mi
11:44 AM	86.0	Turn off onto Ramp for 0.5 mi towards I-680 / CA -84 / Fremont / San Jose / Sunol / Dumbarton Br
11:45 AM	86.5	Merge onto SR-84 [Calaveras Rd] (East) for 109 yds
11:45 AM	86.6	7 At 8512 Calaveras Rd, Sunol, CA 94586, return West on SR-84 [Calaveras Rd] for 98 yds
11:45 AM	86.6	Turn off onto Ramp for 0.2 mi towards Fremont / San Jose
11:45 AM	86.8	Merge onto I-680 [Sinclair Fwy] (South) for 12.9 mi
12:00 PM	99.7	Turn off onto Ramp for 0.4 mi
12:01 PM	100.1	8 At I-680, Milpitas, CA 95035, stay on Ramp (South) for 0.4 mi
12:02 PM	100.6	Merge onto I-680 [Sinclair Fwy] (South) for 0.7 mi

San Jose BMW

1886 W San Carlos • San Jose, CA 95128 • Phone: 408-295-0205 • Email: sjbmw@sjbmw.com

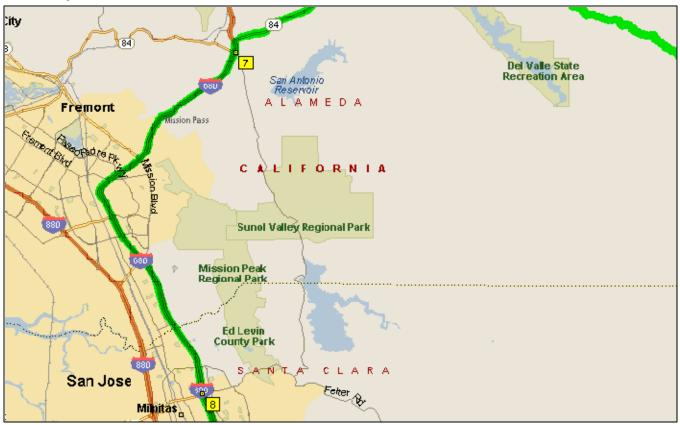


12:03 PM	101.3	Turn off onto Ramp for 0.5 mi towards Landess Avenue / Montague Expwy
12:04 PM	101.7	Continue (West) on Landess Ave [Montague Expy] for 98 yds
12:04 PM	101.8	Continue (West) on Montague Expy for 1.7 mi
12:07 PM	103.5	Continue (South-West) on CR-G4 [Montague Expy] for 164 yds
12:07 PM	103.6	Bear RIGHT (West) onto Ramp for 0.5 mi towards I-880 / San Jose
12:08 PM	104.1	Merge onto I-880 [Nimitz Fwy] (South) for 4.9 mi
12:14 PM	109.0	Turn off onto Ramp for 0.2 mi
12:14 PM	109.2	Continue (South) on N Bascom Ave for 0.9 mi
12:17 PM	110.1	Turn LEFT (East) onto W San Carlos St for 0.2 mi
12:17 PM	110.3	9 Arrive 1886 W San Carlos St, San Jose, CA 95128

Ride Resources

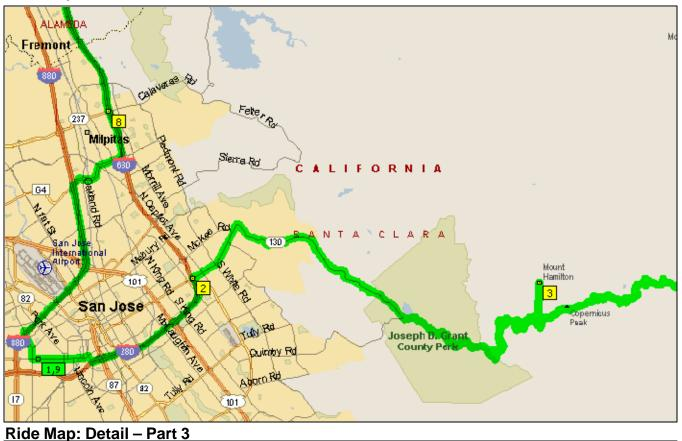
Please visit <u>www.sjbmw.com</u> » community to find a list of useful resources.

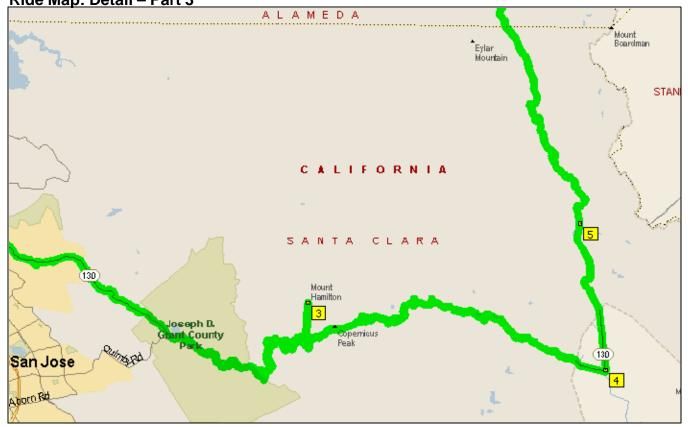
Ride Map: Detail – Part 1





Ride Map: Detail – Part 2





San Jose BMW 1886 W San Carlos • San Jose, CA 95128 • Phone: 408-295-0205 • Email: sjbmw@sjbmw.com



Ride Map: Detail – Part 4

